

RESEARCH ARTICLE

# Discovery of topological constraints on spatial object classes using a refined topological model

Ivan Majic, Elham Naghizade, Stephan Winter, and Martin Tomko

Department of Infrastructure Engineering, The University of Melbourne, Australia

Received: August 16, 2018; returned: September 25, 2018; revised: November 6, 2018; accepted: February 7, 2019.

**Abstract:** In a typical data collection process, a surveyed spatial object is annotated upon creation, and is classified based on its attributes. This annotation can also be guided by textual definitions of objects. However, interpretations of such definitions may differ among people, and thus result in subjective and inconsistent classification of objects. This problem becomes even more pronounced if the cultural and linguistic differences are considered. As a solution, this paper investigates the role of topology as the defining characteristic of a class of spatial objects. We propose a data mining approach based on frequent itemset mining to learn patterns in topological relations between objects of a given class and other spatial objects. In order to capture topological relations between more than two (linear) objects, this paper further proposes a refinement of the 9-intersection model for topological relations of line geometries. The discovered topological relations form topological constraints of an object class that can be used for spatial object classification. A case study has been carried out on bridges in the OpenStreetMap dataset for the state of Victoria, Australia. The results show that the proposed approach can successfully learn topological constraints for the class bridge, and that the proposed refined topological model for line geometries outperforms the 9-intersection model in this task.

**Keywords:** topology, classification, OpenStreetMap, data mining, machine learning, frequent itemset mining, qualitative relations

#### 1 Introduction

Responsive maintenance of spatial data and its quality is becoming difficult due to the increase of the volume of collected data and its heterogeneity. In the traditional data collection processes, when a spatial object is created it is annotated with attributes, where at least the class of the object it belongs to is captured (e.g., a spatial object annotated as a bridge belongs to the bridge class). To help with this process of annotation, textual definitions of the class semantics are supplied in taxonomies (or object catalogues) and often standardized for interoperability. The association of a surveyed or manually vectorized spatial object with an object class is performed by a human operator, interpreting the definition and deciding which class the object belongs to. This may happen during data collection (e.g., a surveyor annotating the measured geometries) or in a separate, consecutive process.

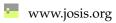
Consider the definition of a *bridge* from the Merriam-Webster dictionary: "a structure carrying a pathway or roadway over a depression or obstacle (such as a river)." Such a classification is problematic because it depends on human judgment. (Is what this bridge carries a pathway or a roadway? Could a railway also be carried by a bridge?) Uncertainty in the interpretation of a definition leads to inconsistent or even erroneous object classifications across the dataset, especially if performed by different operators [3]. This is becoming a salient problem in the context of global datasets where cultural and linguistic differences may impact the definition interpretations [30]. Furthermore, volunteered geographic datasets [20], such as OpenStreetMap (OSM) often do not prescribe strict object classifications and often impose only vague and fluid rules. For example, the OSM wiki page for the attribute key bridge describes a bridge as "an artificial construction that spans features such as roads, railways, waterways or valleys and carries a road, railway or other feature." It also lays out guidelines on how to map and tag a bridge. However, none of these guidelines are enforced in OSM, so contributors can map and tag bridges however they see fit. Hence, the question arises: how can the classification of spatial objects be improved and the quality of classification assured efficiently in a way that does not require ground truth?

A number of classes of spatial objects are defined not only by their attributes, but also through their functional properties, stemming from their spatial configuration with respect to other objects. Arguably, a defining feature of a *bridge* is that it *carries* a *way over* some *obstacle*, rather than the distinction between the carried structure being a pathway, roadway, or railroad. Thus, following the notion that topology matters and metric refines [18], this paper investigates the role of topology as the defining (although possibly not the sole) characteristic defining the class of certain spatial objects.

Based on the observation that topology defines the function of many spatial objects, we hypothesize that patterns in topological relations between spatial objects in large spatial datasets can be analyzed to classify spatial objects. Thus, the detailed questions addressed in this paper are:

- How can the topological relations between spatial objects be effectively analysed to find patterns?
- How can the patterns in topological relations be used to define classes of spatial objects?

This paper proposes a data mining approach based on frequent itemset mining to learn frequent topological relation patterns between objects of a given class and other spatial objects. Given a selection of spatial objects, the proposed method analyses all the topological



relations between these objects and other spatial objects that are not disjoint from them. This paper shows that for some classes of spatial objects, topological relations are characteristic and defining. The aim of this research is to discover topological relations that form topological constraints of an object class and can be used (possibly with other attributes and geometrical properties) either to correct inconsistencies in spatial databases, or to infer the class of newly imported spatial objects.

Furthermore, this paper also proposes a refinement of the 9-intersection model of topological relations of line geometries [17]. The existing model is characterizing binary relations and cannot describe scenarios where more than two objects are involved. This is particularly important in networks, where there may be the need to show that a certain segment is connected to the rest of the network on both sides. Thus, the refinement proposed here examines whether the core line object is connected to its surrounding objects on both or only one of its ends (i.e., start and end point).

This paper makes the following contributions:

- It shows that topology strongly contributes to the definition of spatial object classes;
- It refines existing models of topological relations to describe line-line relationships in more detail;
- It provides an automated approach for learning topological constraints from data;
   and
- It shows that topology can contribute to the detection of spatial object misclassifications.

The remainder of this paper is structured as follows. Section 2 gives an overview of the related work. Section 3 discusses how topology can be used to define classes of spatial objects. Section 4 presents the proposed methodology for mining topological relations and automated learning of topological constraints. Section 5 explains the undertaken case study and lays out results. Section 6 discusses the results. Section 7 gives conclusions and directions for future work.

#### 2 Related work

Topological relationships are a fundamental part of spatial configuration analysis, and have received much attention from researchers. In the early 1990s, numerous studies focused on formalizing topological relations. The first notable model, the 4-intersection model, was proposed by Egenhofer and Franzosa [16] based on point-set analysis of binary relationships between two objects' interiors and boundaries. The 4-intersection model was later succeeded by the 9-intersection model (9IM) [17], which takes into consideration objects' exteriors as well. The intersection of the three point sets is defined as sharing at least one point between them. Such intersection test results (i.e., 1 or T for an intersection relationship, 0 or F if not) are usually represented in a  $3 \times 3$  matrix. The 9IM has later been extended into a dimensionally extended 9-intersection model (DE-9IM) [11–13] which captures not only the results for intersection tests between objects' interiors, boundaries, and exteriors, but also analyzes the dimensionality of the intersection. In contrast, Hadzilacos et al. [22] proposed a model that utilizes predicate calculus to express topological relations, while the RCC-8 model proposed by Randell et al. [32] is based on interval logic. Although these models use different methods, they can all be used to express topological relations

between objects. In this paper, the 9IM is used as foundation because of its broad use and its dimensionally extended version (DE-9IM [12]) being accepted as the standard reference by ISO [25] and the OGC, and ISO/OGC compliant software implementations. Integrity constraints enable one to detect and evaluate data loaded into a database to reduce the insertion of inconsistent entries. Topological relations, however, have been only weakly researched for grounding integrity constraints on spatial objects in spatial databases (i.e., topological constraints). Borges et al. [8] discussed the importance of identifying integrity constraints at the conceptual level, reflecting on the complexity of spatial data models in contrast to aspatial databases. In particular, the complexity of part-of relationships in geographical data was encountered in their research. Here, we expand further, but focusing on topological characteristics of objects such as bridges, with particular constraints assuring the connectivity of a topological (network) structure and bridging across other objects. Since the 9IM is unsuitable to describe these characteristics, we propose a refinement of the 9IM to capture the necessary nuances.

An overview of spatial integrity constraints is given by Vallieres et al. [36]. They have divided spatial relations into metrical relations (i.e., dealing with measurable characteristics of objects; e.g., distance and direction), and topological relations (i.e., concerning properties that are invariant under topological transformations; e.g., overlap or disjoint). They describe inconsistencies in data as violations of spatial integrity constraints that can occur during the data acquisition process or following the integration of data from different sources or of different accuracy. They further review international standardization efforts focused on spatial integrity constraints. The authors show that these standards mainly concern the use and documentation of the 9-intersection model for describing topological relations.

Furthermore, Mäs [31] has investigated the reasoning algorithms that can be used for checking the internal consistency of a set of spatial semantic integrity constraints. These algorithms can be used to find conflicting and redundant constraints, and thus improve their overall quality.

Subsequently, Bravo and Rodriguez [10] presented a formalization of spatial semantic integrity constraints. Alongside spatial and topological characteristics of objects, these constraints also consider how those characteristics relate to objects' semantics. They can be used for more complex analyses, such as ensuring that states or countries do not overlap. Although the direct analysis of semantics is outside the scope of this paper, it proposes a logical next step for automated constraint learning through data mining and machine learning.

Brando et al. [9] have proposed that specifications for user generated spatial content such as VGI may be automatically built by analyzing user keywords and content from sources such as Wikipedia, WordNet, or national mapping agencies' databases. Spatial object feature types, attributes types, and relationship types are used to structure spatial data, and to help define spatial object classes, sub-classes, and super-classes among other specifications. These specifications are supposed to improve the internal consistency of such volunteered spatial information by providing consistent guidelines for contributors in situations where they do not already exist. In this paper, rather than extracting the spatial object classes from an already structured source such as Wikipedia, we investigate whether patterns in topological relationships can help intrinsically define classes of spatial objects.

Ours is not the first study that concerns the topological characteristics of bridges. A study of bridges and tunnels and 3D-GIS has been carried out by Gröger and Plümer [21].

The authors have extended the existing axiomatic characterization of 3D surfaces to the case of handles [2], which are suitable for describing bridges and tunnels in 3D models. Although the objects of their study are very similar to objects of the case study in this paper, the concept of handles is applicable only to 3D models. As 2D and 3D representations of bridges call for different approaches, these findings are not directly applicable to fundamental 2D spatial datasets.

Finally, a series of studies closest to the focus of our paper, the automated learning of topological constraints and objects' classes, has been carried out by Ali et al. [3–5]. In [4], they have introduced two methods for checking the hierarchical consistency and classification plausibility of VGI data. The latter method is particularly interesting because it uses machine learning to learn a classifier. This study was restricted to areal objects, and the authors have used a K nearest neighbors (KNN) method to learn a classifier for the distinction between parks and gardens based on their areas. In their following studies [3, 5], the authors moved from KNN to association rule mining and incorporated objects' semantics into the analysis. While these approaches are successful in predicting certain object classes, they fail for others. The authors justified the training of the classifier on the data itself with the assumption that the majority of the data in the source database is of sufficient quality. The same assumption is adopted in our paper as well. The approach proposed here is applied to linear objects but can equally be applied to other types of geometries. Using frequent itemset mining, we investigate only topological relations between objects, leading to a simpler and tractable method.

## 3 Topology and classes of spatial objects

For many classes of spatial objects, topology may define their function. For example, a road segment should be connected to other road segments, so that the road network in the dataset remains routable. However, in some specific situations the topological properties of objects may be violated. Considering the road example, if a road is disconnected from the network for some reason such as on-going construction or a disaster that has affected the surrounding roads, it does not change the fact that it is still a road. On the other hand, the question whether such road is still fully functional may be open for discussion.

Most current approaches for spatial data quality assurance manually define which topological relations an object of a given class should have with other objects of other classes to be considered valid. These topological constraints are usually defined per object class [31], constrained to binary relationships, and captured in validation rules. An example of a topological constraint for the road class is *a road should be connected to at least one other road*. All the roads disconnected from the network will then be classified as invalid due to the violation of this topological constraint.

Most spatial databases currently define object classes through manual attribute annotation. However, there has been work on utilizing the semantic similarity measurements to provide annotators with recommendations, and thus reduce the semantic heterogeneity in the data [37]. Past work has also investigated how object classification is dependent on a set of attributes of the objects [3, 24].

Table 1 shows three different definitions of bridges. These definitions are based on a combination of functional properties of objects strongly dependent on the satisfaction of topological relationships (e.g., a bridge *spans* obstacles and *carries* a road). Such verbal defi-

nitions may, however, be incomplete and insufficiently specific, thus interpreted differently by different operators during the manual object classification. For example, the first two definitions both identity the function of a bridge in providing passage over an obstacle (i.e., "carrying a pathway" and "providing passage"). However, the word *obstacle* is absent from the third definition where it is only stated that a bridge spans features. Also, it is not completely clear from the third definition that a bridge should provide passage. All the examples of the features carried by a bridge do provide passage, but the term "other feature" may be too open for interpretation by the operators.

Source	Definition of a bridge
Merriam-Webster	"Bridge is a structure carrying a pathway or roadway over a
	depression or obstacle (such as a river)."
Wikipedia	"Bridge is a structure built to span physical obstacles without
	closing the way underneath such as a body of water, valley, or
	road, for the purpose of providing passage over the obstacle."
OpenStreetMap Wiki	"Bridge is an artificial construction that spans features such
	as roads, railways, water ways or valleys and carries a road,
	railway or other feature."

Table 1: Alternative definitions of a *bridge*.

The underlying assumption for a data-driven approach to learn object classifications is that the majority of objects in the dataset is classified correctly. Here, we assume that topological relations between objects can be mined for patterns that occur frequently. Thus, if the majority of objects of a class frequently satisfy the same topological relationship with other objects, this pattern can be learned and used to classify further spatial objects. For example, if the majority of roads in the dataset are connected to other line objects (e.g., other roads), then this pattern can be adapted as a rule. Thus, if there are some roads that are not connected to any other linear objects, they would be seen as potentially erroneous and should be inspected. In this study, we assume that there is one dominant pattern of topological relations for a given object class. Nonetheless, there may be cases where the object class is a generalization of multiple sub-classes with highly distinct patterns. In such cases, defining the entire object class based on only one pattern may be too general. However, this non-trivial problem of detecting aggregate classes of objects (e.g., transport infrastructure) based on detected patterns is not in the scope of this paper, and may be addressed in future studies.

To realize the stated assumption, it is necessary to identify a model of topological relationships that is expressive enough to capture the functional characteristics of the classes to which it is applied. In this study, we focus on the case of linear objects connected in a network structure (such as a road network) and the topological relationships that can capture the functional distinction between standard road segments and bridges or other structures facilitating carrying over of structures.

#### 3.1 Model of refined topological relations for line objects

When representing topological relations between two objects using the 9IM only relationships between two objects can be captured. Figure 1 shows three different scenarios that include three objects with line geometries. In all three scenarios, objects B and C share

exactly one point with object A. Furthermore, topological relations between A and B or C have the same 9IM representation in all cases from Figure 1—meets (Table 2a). Table 2c shows the topological relations between objects A, B, and C in all three scenarios. From the first two columns of that table, it can be seen that these topological scenarios cannot be distinguished using only the 9IM representation of the topological relationships between  $\{A, B\}$  and  $\{A, C\}$ . On the other hand, if the topological relations between  $\{B, C\}$  were also considered, the 9IM could show that scenarios 1 and 2 are topologically different. However, in this case scenario 3 would be identical to scenario 2 and different from scenario 1 (Table 2c). If A was an object such as a bridge or a tunnel, the important distinction between these cases would be to capture the connectivity to other objects such as road segments on both sides, and the given examples show that the 9IM is not able to do that. Thus, this paper first proposes a refinement of the 9IM for linear objects beyond binary relations.

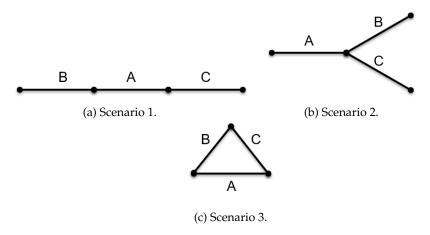


Figure 1: Three topological scenarios between three line objects A, B, and C.

	Interior	Boundary	Exterior		Interior	Boundary	Exterior
Interior	F	F	$\overline{T}$	Interior	F	F	T
Boundary	F	T	T	Boundary	F	F	T
Exterior	T	T	T	Exterior	T	T	T

(a) 9IM for the topological relation *meets*.

(b) 9IM for the topological relation *disjoint*.

	Scenario 1	Scenario 2	Scenario 3
A and B	meets	meets	meets
A and C	meets	meets	meets
B and C	disjoint	meets	meets

(c) Topological relations between objects in three topological scenarios from Figure 1.

Table 2: 9IM between object *A*, *B*, and *C* in Figure 1.

### 3.2 Computing refined topological relations of line objects

The purpose of this refined model is to find out if the topological relations between a *core* object with line geometry and other *peripheral* objects are symmetrical (i.e., present on both sides, like in Figures 1a and 1c) or asymmetrical (i.e., present only on one side of the line, like in Figure 1b). In this study, symmetry is only defined and tested for peripheral objects which are topologically related to the end points of the core object (i.e., is not defined for a peripheral line crossing the core object). Also, we do not make any further claims of the mathematical properties of this model (e.g., homeomorphism). Applied in combination, *Algorithm 1* and *Algorithm 2*<sup>1</sup> enable us to capture the relationships between more than two non-disjoint objects through their refined topological relation.

The goal of Algorithm 1 is to compute the topological relation between the core object and a single peripheral object in a way that shows if the peripheral object is connected to the the start point or the end point of the core object. It requires a single core line object and a single peripheral object as input (e.g., objects A and B from Figure 1). Although the core object may have many peripheral objects, Algorithm 1 only considers one peripheral object at a time, and ought to be run separately for all peripheral objects. Let the geometry of the core object be called *geom1*, and the geometry of the peripheral object be called *geom2*. First, the 9IM relation between geom1 and geom2 is calculated. Then, the 9IM relations between each of the geom1's boundary points (the start and end point of a line constitute its boundary) and geom2 are calculated. These steps produce three topological relations which are used as input in the Algorithm 1; one between geom1 and geom2 (i.e., REL in Algorithm 1), one between the start point of geom1 and geom2 (i.e., RS in Algorithm 1), and one between the end point of geom1 and geom2 (i.e., RE in Algorithm 1). In this paper, the start and end points of the core line object do not relate to its direction, but are terms used only to differentiate the line object's two extremes. They are extracted directly from the geometry of the line object in the OSM and are usually determined at the time when geometry is created (i.e., the first point of the geometry that user enters will be its start point, and the last entered point will be its end point). Thus, the approach proposed here differs from approaches based on directed line segments [27], or oriented regions [28] that are often used for modelling movement trajectories.

Next, these three topological relations need to be conflated into one topological relation between *geom1* and *geom2*, which also distinguishes the side of *geom1* that *geom2* is related to. Unlike line geometries, point geometries do not have a boundary. If a point geometry is related to another geometry, its interior must be related to that other geometry (for more examples and specifics of topological relations with different geometries see [33]). As a result, in the last two topological relations above, only the parts of the 9IM that consider the interior of the point are considered. As shown in Table 2a, this information is usually contained in the first three elements (i.e., first row) of the 9IM (Algorithm 1 line 1).

For the first three values in the 9IM between the start point of *geom1* and *geom2*, T values are substituted with S to denote that *geom2* is topologically related to the start point of *geom1*. Similarly, in the 9IM for the end point of *geom1*, T values are substituted with E. As a result, topological relations between start and end point of *geom1* and *geom2* are now each represented with three values that show if the interior of the point is related to the interior, boundary, and exterior of *geom2* (Algorithm 1 lines 2-3).

<sup>&</sup>lt;sup>1</sup>https://github.com/SelfHealingMapsProject/Extended-topological-relations-for-line-objects



To combine these relations into one relation, each of the three values in relation for the start point of *geom1* and *geom2* is compared to the corresponding value in the relation between the end point of *geom1* and *geom2* (Algorithm 1 lines 6-16). If both values are negative (FF), this means that neither the start nor the end point of *geom1* intersect the interior, boundary, or exterior of *geom2*). Thus, F is returned as a value for the unified relation in this case. If values are SF, only the start point of *geom1* is related to *geom2*, and S is returned. Accordingly, if values are FE, only the end point of *geom1* is related, and E is returned. Finally, values SE mean that both start and end point of *geom1* are related to *geom2*, and B is returned into the unified relation. At this point, a three-value representation of the topological relationship between the start and end point of *geom1* and *geom2* is available. This representation is finally used to replace the values in the standard 9IM between *geom1* and *geom2* that regard the boundary of *geom1* (Algorithm 1 lines 20-21). These values are usually in the second row of the 9IM matrix (Table 2a).

#### Algorithm 1 Refined topological relations for line objects.

```
Require: A line geometry (geom1) of one object from the class that is being analyzed (e.g., bridge), and a line or polygon geometry of another object (geom2)
```

```
\label{eq:local_relate_9IM} \begin{array}{l} \textbf{Input: } REL \leftarrow relate\_9IM(geom1,geom2), RS \leftarrow relate\_9IM(start\_point(geom1),geom2), \\ RE \leftarrow relate\_9IM(end\_point(geom1),geom2) \end{array}
```

- 1: In RS and RE, keep only the 3 values that regard the relations between the points' interiors and the other object
- 2: Change all positive (True) values in RS to 'S' in order to denote that this relation refers to start point
- 3: Change all positive (True) values in RE to 'E' in order to denote that this relation refers to end point

```
4: i \leftarrow 0
 5: result \leftarrow ```
 6: while i \leq 3 do
         x = RS[i] + RE[i]
 8:
        if x = FF then
             y \leftarrow \mathbb{F}
10:
         else if x = SF then
11:
            u \leftarrow S
12:
         else if x = FE then
13:
             y \leftarrow E
14:
         else if x = SE then
15:
             y \leftarrow \mathsf{B}
16:
         end if
17:
         result \leftarrow result + y
18:
19: end while
```

20: In *REL*, replace the values regarding the boundary of geom1 with result—a combination of relations between start point of geom1 with geom2, and end point of geom1 with geom2

```
21: REL[3:6] \leftarrow result
```

22: Return  $\overrightarrow{REL}$ 

Algorithm 2 shows the second step of the 9IM refinement. Here, the topological relations between the core object and all the peripheral objects in the dataset have already been analyzed with Algorithm 1. The goal of Algorithm 2 is to analyze these relations in order to see if they are symmetrical for the core object.

Because of Algorithm 1, relations for objects that are related to the boundary of the core object are encoded with S if they are only related to its start point, E if they are only related to its end point, and B if they are related both to its start and end point. For relations that are encoded with S or E, this algorithm determines if the same relation is present on the

opposite side of the core object. To test this, when a relation contains S or E, its reverse relation is calculated. This is done by substituting all occurrences of S in a relation with E, and by substituting all the occurrences of E with S in order to construct the same exact topological relation but touching the other point of the core object's boundary (Algorithm 2 lines 3-4). Then if the reverse relation is also present in the relations that the core object has with other peripheral objects, it can be concluded that the relation is symmetrical.

If a relation is present on both sides of the core object, it gains a suffix both. On the other hand, if a relation is present only on one side of the core object, it is added a suffix single (Algorithm 2 lines 5-14). It is important to note that the ordering of the start and end point is determined by the order in which the points are inserted when the geometry is being created. Because of this, start and end point do not have any semantic meaning and in practice depend on the order of data entry. In this model, they are used only to ascertain the existence of a relation on both sides of the core object.

#### **Algorithm 2** Grouping refined topological relations for a line object.

**Require:** A set of all topological relations that one line object has with other objects, where topological relations are represented as refined topological relations for line objects as per Algorithm 1

```
1: result \leftarrow []
2: for relation in relations do
       if S in relation and E in relation then
          Calculate the reverse relation by replacing all occurrences of S in relation with E, and by replacing all
   occurrences of E in relation with S
          if reverse in relations then
              Replace all occurrences of E and S in reverse relation with T
 7:
              reverse\_relation = reverse\_relation + -both
8:
              result = result + reverse\_relation
              Delete the first occurrence of reverse_relation in relations array
10:
              Replace all occurrences of {\tt E} and {\tt S} in reverse relation with {\tt T}
11:
12:
              reverse\_relation = reverse\_relation + -single
13:
              result = result + reverse\_relation
14:
           end if
15:
           result = result + relation
16:
17:
       end if
18: end for
19: Return result
```

Finally, to illustrate the differences between the refined topological relations for line objects and the 9IM, Table 3 shows their comparison based on the topological scenarios from Figures 1 and 2. Figure 2 shows the scenarios that include more than two peripheral lines (Figures 2a, 2b, and 2c), and scenarios where peripheral objects have polygon geometries (Figures 2e and 2f). Figures 2d and 2g show scenarios where the core line object is connected to a single peripheral object on both sides. In these examples it can be seen that Algorithm 1 substitutes occurrences of T with S and E to encode if the object is related to the start or the end point of the line geometry (i.e., object A in Figure 1). This information is then used in Algorithm 2 to explore if a relation is symmetrical and present on both sides of the core line geometry (Figure 1a), or if it is present only on one side of the geometry (Figure 1b).

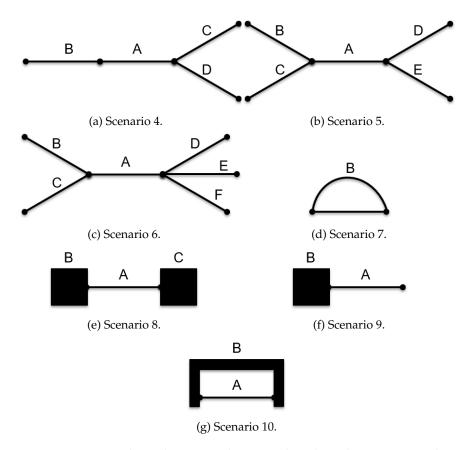


Figure 2: Two topological scenarios between three line objects *A*, *B*, and *C*.

## 4 Discovering object classes by topological relationships

The proposed data-driven approach for object classification has the advantage of not relying on human interpretation of a class definition. In this paper, the learned frequent patterns in topological relationships among spatial objects are called the *model*.

As the model is learned based on all labelled instances of a class, it operationalizes an extensional definition of an object class [29]. This can also be seen as a data-driven or bottom-up approach [34], which differs from intensional definitions that are formalized prior to object creation and classify objects based on their alignment with the definition (e.g., definitions from Table 1).

Once learned, the model can be used to validate the existing classification of objects in the dataset, or to classify new data records. The aim is to find objects in the specified class that differ in their topological relationships from the majority of objects in the same class. This aim differs from the usual quality assessment approaches that use ground truthing to validate data [19,23,38], and follows the trend of more recent studies that propose intrinsic approaches which do not have a need for the ground truth [6,26]. Table 4a shows a typical contingency table when the quality of a dataset is assessed against ground truth. Columns

Scenario	9IM	Algorithm 1	Algorithm 2
Figure 1a	FFTFTTTTT, FFTFTTTTT	FFTFSETTT, FFTFESTTT	FFTFTTTTT-both
Figure 1b	FFTFTTTTT, FFTFTTTTT	FFTFESTTT, FFTFESTTT	FFTFTTTTT-single, FFTFTTTTT-single
Figure 1c	FFTFTTTTT, FFTFTTTTT	FFTFSETTT, FFTFESTTT	FFTFTTTTT-both
Figure 2a	FFTFTTTTT, FFTFTTTTT FFTFTTTTT	FFTFSETTT, FFTFESTTT FFTFESTTT	FFTFTTTTT-both, FFTFTTTTT-single
Figure 2b	FFTFTTTTT, FFTFTTTTT FFTFTTTTT, FFTFTTTTT	FFTFSETTT, FFTFSETTT FFTFESTTT	FFTFTTTTT-both, FFTFTTTTT-both
Figure 2c	FFTFTTTTT, FFTFTTTTT, FFTFTTTTTT, FFTFTTTTTT,	FFTFSETTT, FFTFSETTT, FFTFESTTT, FFTFESTTT	FFTFTTTTT-both, FFTFTTTTT-both, FFTFTTTTT-single
Figure 2d	FFTFTFTFT	FFTFBFTFT	FFTFBFTFT
Figure 2e	FFTFTTTTT, FFTFTTTTT	FFTFSETTT, FFTFESTTT	FFTFTTTTT-both
Figure 2f	FFTFTTTTT	FFTFSETTT	FFTFTTTTT-single
Figure 2g	FFTFTFTTT	FFTFBFTTT	FFTFBFTTT

Table 3: Topological relations between object *A* and other objects in Figure 1 represented with the 9IM, Algorithm 1, and Algorithm 2.

in the contingency table show how real-world features should be classified, while the rows show how the corresponding data are actually classified in the dataset.

	Ground truth		
	class	not class	
Dataset class not class	TP	FP	Data
not class	FN	TN	Data

	class	not class
Dataset class	TP	FP
Dataset class not class	FN	TN

(a) Ground truth vs. Dataset.

(b) Dataset vs. Model.

Model

Table 4: Variants of contingency tables comparing data against ground truth or against a model, respectively. True positives (TP) are objects that are correctly classified, false positives (FP) are objects which have been classified into a class incorrectly. False negatives (FN) are objects that have been omitted, and true negatives (TN) are objects that have been correctly classified as not part of a given class.

On the other hand, the approach proposed in this paper compares the existing classification to the classification performed by the model, as shown in Table 4b. It is important to note that the proposed approach uses only the objects that are classified into the given class (i.e., first row of Table 4a) for learning the model. This enables it to be used in cases when ground truth is not available.

There are two types of errors that the proposed method can detect in the classification of objects. The first type is when an object is classified into the given class in the data, but the model classifies it as not a part of that class. These errors correspond to *FP* in Table 4b.

The other type is when objects should belong to the given class in the data, but they do not. These are errors by omission and correspond to *FN* in Table 4b.

However, the detected errors do not always have to be caused by incorrect classification, and the issue does not have to be caused by the core object that is being analyzed. For example, a bridge object that does not cross any peripheral objects in the data may be caused by the misplacement of the peripheral object in the data (e.g., a river is misplaced in the data), by the misplacement of the bridge in the data, or by the absence of the obstacle object from the data due to the incompleteness (e.g., a river is missing from the data) or the obstacle object being out of the scope of the dataset (e.g., terrain depressions may be crossed by bridges and not present in the data).

#### 4.1 Approach

This paper proposes a methodology that mines topological relations for a given object class using the frequent itemset mining method [1] to learn the most frequent topological relations that the objects of that class have with other objects in the dataset. Figure 3 shows a flowchart containing the steps of the proposed method.

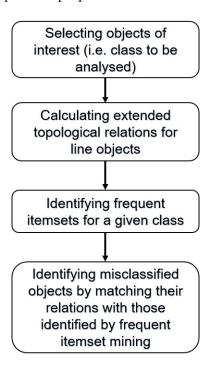


Figure 3: Steps of the proposed method.

The first step in this approach is to select objects of interest from a spatial dataset—these will represent the set of core objects. For example, in the case study presented in Section 5, all the instances of the class *bridge* in a spatial dataset are selected as core objects.

After selecting objects of interest, the topological relations between these core objects and all other peripheral objects in the dataset are computed using the refined topological

relations for line objects proposed in Section 3. Only the peripheral objects that are not disjoint from the core object have been considered. Since these topological relations are the input of the frequent itemset mining process, this step can be seen as feature engineering.

Finally, for each of the selected core objects, their topological relations with peripheral objects are analyzed to extract the most frequently occurring topological relations. This enables automated inference of principal topological constraints for the class of objects of interest.

#### 4.2 Frequent itemset mining

We aim to learn which topological relations occur frequently among spatial objects of a given class. This is a typical *frequent itemset mining* task and can be achieved by retrieving the topological relations for the objects of interest and mining the recurrent topological patterns among them. Frequent itemset mining is the first step in the association rule mining process, aiming to identify associations between items in transactions [1]. In a database, a transaction usually corresponds to a row and items in a transaction correspond to column cells in a row. The aim is to find a set of items that frequently appear together [7].

Let a set  $B = \{i_1, \ldots, i_m\}$  of items be called the item base, and a database  $T = \{t_1, \ldots, t_n\}$  containing transactions. In this case item base B contains all items that occur in database T. The term itemset refers to any subset of B and can be denoted as  $I \subseteq B$ . A typical way to express how frequently an itemset occurs in the database is through computing the *support* of an itemset. The support of the itemset I is the number of transactions, i.e.,  $t_j, 1 \le j \le n$ , in T that contain itemset I. It can also be expressed as the ratio of transactions that contain I to all transactions in T [7].

The proposed approach adopts the a priori algorithm [1] to find the frequent itemsets in the dataset. There is no constraint set on the length of itemsets that should be retrieved, and the only threshold used is the minimum support of an itemset. In this study:

- *items* are topological relations that objects of a given class have with other objects in the database, and which are expressed using the refined topological relations for line objects,
- transactions are rows of a database table where one row contains all topological relations between a core object and peripheral objects in the database (i.e., there is exactly one transaction for each core object), and
- *itemsets* are sets of topological relations that occur together in the same transaction, i.e., for one core object.

Figure 4 shows three examples of bridges (core objects) and their topological relations with other (peripheral) objects. The topological relations between each bridge in the examples and the peripheral objects can be seen as items and can be listed as transactions (Table 5). Here we use the common names for topological relations (i.e., meets, crosses, meets) instead of the refined topological relations, for the purpose of demonstrating the frequent itemset mining method. Then, itemsets can be formed by finding combinations of different topological relations that occur together in transactions. Finally, support for these itemsets can be calculated by dividing the count of all transactions where they occur with a total number of transactions, as shown in Table 5b.

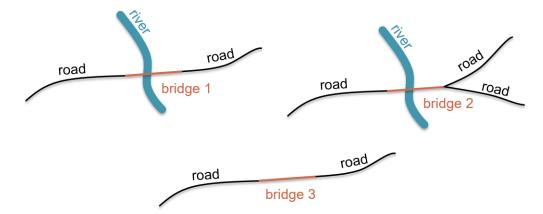


Figure 4: Examples of bridges and their topological relations with other objects.

Topological relations		
Bridge	Member relations	
1	meets, crosses, meets	
2	meets, crosses, meets, meets	
3	meets, meets	

Frequent itemsets			
Itemset	Support		
(meets)	3/3 = 100%		
(crosses)	2/3 = 66%		
(meets, crosses)	2/3 = 66%		

(a) Dataset transactions consisting of (b) Frequent itemsets and their supports. topological relations.

Table 5: Dataset transactions consisting of topological relations (left), and frequent itemsets and their supports (right) for examples of bridges shown in Figure 4.

## 5 Case study on bridges in OSM

To evaluate the proposed method, we consider *bridge* objects in the OpenStreetMap (OSM) dataset. In the case study, all the instances of class *bridge* are analyzed to learn their most frequent topological relations with their surrounding objects. Apart from the topological relations themselves, the different types of geometry of the peripheral objects (i.e., line or polygon) are distinguished as well. Thus, results are shown in the form of frequent itemsets that consist of topological relations between bridges as core objects and peripheral objects, together with corresponding supports.

#### 5.1 Dataset and experimental setup

We extracted raw OSM data for the State of Victoria, Australia through the OSM *Overpass API*<sup>2</sup>. The experimental setup consists of a *PostgreSQL 9.5.13*<sup>3</sup> database with the *PostGIS 2.4.2*<sup>4</sup> extension, where OSM data were imported using the *osm2pgsql 0.88.1*<sup>5</sup> importer.

<sup>&</sup>lt;sup>2</sup>http://wiki.openstreetmap.org/wiki/Overpass\_API

<sup>&</sup>lt;sup>3</sup>https://www.postgresql.org/

<sup>4</sup>http://postgis.net/

<sup>&</sup>lt;sup>5</sup>http://wiki.openstreetmap.org/wiki/Osm2pgsql

A preselection step was used to select bridge objects from the raw data. It was guided by the OSM wiki documentation which specifies that bridges should have a line geometry and should contain a *bridge*=\* tag. Thus, objects that were annotated as bridges but did not have a line geometry were excluded from the experiment. Furthermore, objects tagged as *bridge*=no were also excluded. Note that this preselection was applied only to identify the set of core objects (*bridges*) in the dataset. For peripheral objects related to bridges, all objects with a line or polygon geometry were considered. The counts of line objects and bridges in this dataset are shown in Table 6. These counts are used to calculate the support of frequent itemsets and consequently to identify patterns.

Number of line objects	450 230
Number of line objects annotated as bridge	10870
Number of polygon objects	404221

Table 6: Numbers of line features and bridges in the OSM dataset for the state of Victoria, Australia.

In order to compare the proposed refined topological relations for line objects to the 9IM, all experiments were evaluated with both representations of topological relations. All topological relations in the results are represented with aliases for improved readability (Table 7), and the illustrations of the topological relations are shown in Figure 5.

Alias	Refined topological relations for line objects	9IM
meets-linestring-both	FFTFTTTT-linestring-both	_
meets-linestring	_	FFTFTTTTT-linestring
crosses-linestring	TFTFFBTTT-linestring	TFTFFTTTT-linestring
within-polygon	TFFBFFTTT-polygon	TFFTFFTTT-polygon

Table 7: Aliases used for topological relations in the results.

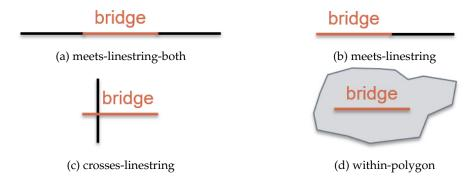


Figure 5: Illustrations of the topological relations that are present in the results.



#### 5.2 Support threshold for frequent itemsets

The minimum support threshold for discovery of the frequent itemsets has been set to 20% in this case study. This threshold was empirically determined – larger thresholds lead to frequent itemsets that are too specific, while smaller thresholds yield uninformative itemsets. Figure 6 shows how the number of itemsets diminishes with the increase of the minimum support threshold. At the threshold of 1%, both 9IM and the refined topological relations for line objects yield almost 50 itemsets, most of which have support lower than 5%. Also, if the threshold was set to 0.001%, there would be almost 2 000 possible itemsets. On the other side, thresholds of approximately 40% and higher yield less than five itemsets, and the highest possible threshold that would yield at least one itemset would be approximately 90%. Thus, given the assumption of this study that we want to learn the patterns of the majority of the data (i.e., those would be patterns with support of at least 50%), it can be concluded that the 20% threshold provides the best balance between specificity and accuracy of the itemsets.

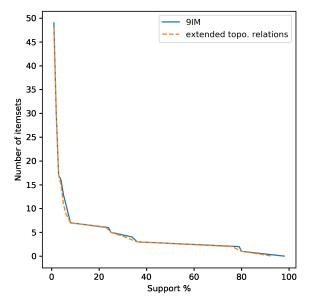


Figure 6: Numbers of the discovered frequent itemsets for different minimum support thresholds, dataset for Victoria.

#### 5.3 Identified frequent itemsets

The proposed method (Section 4) was first applied to the preselected bridges, and the results of this step are shown in Tables 8 and 9. The rows in these tables represent the detected itemsets with support higher than the threshold (i.e., 20%). For example, the first line in Table 8 shows that there are 10 548 bridges in the dataset that have the topological relation meets-linestring with at least one peripheral object. This does not mean that these bridges do not have other topological relations with peripheral objects, as a subset of them

which also have the topological relation crosses—linestring are also present in row three. Also, the examples of itemsets from Table 9 are shown in Figure 7.

item 1	item 2	item 3	support	(%)
meets-linestring	_	_	10548	97.04
_	crosses-linestring	_	8648	79.56
meets-linestring	crosses-linestring	_	8489	78.10
_	_	within-polygon	3819	35.13
meets-linestring	_	within-polygon	3638	33.47
_	crosses-linestring	within-polygon	2623	24.13
meets-linestring	crosses-linestring	within-polygon	2553	23.49

Table 8: Frequent itemsets for bridges in the state of Victoria using the 9IM.

item 1	item 2	item 3	support	(%)
meets-linestring-both	_	_	10001	92.01
_	crosses-linestring	_	8649	79.57
meets-linestring-both	crosses-linestring	_	8190	75.34
_	_	within-polygon	3821	35.15
meets-linestring-both	_	within-polygon	3366	30.97
_	crosses-linestring	within-polygon	2624	24.14
meets-linestring-both	crosses-linestring	within-polygon	2441	22.46

Table 9: Frequent itemsets for bridges in the state of Victoria, using the refined topological relations for line objects.

Consecutively, we apply the identified frequent itemsets on all line objects in the dataset. The frequent itemset mining with the same minimum 20% support threshold was applied to all line objects in the dataset (Tables 10 and 11), to identify unclassified or potentially misclassified objects that satisfy the constraints for the class *bridge*. We thus evaluate how specific the learned topological constraints are to the class *bridge*. In this step, no preselection other than restricting the set to line objects has been made.

#### 5.4 Results

Assuming that the majority of data in the dataset is classified correctly, the existing classification in the dataset has been used as the ground truth for evaluation of the results. Contingency tables were created to evaluate the classification performed by the learned model (Tables 12 and 13). They relate to the conceptual contingency table (Table 4b), as the ground truth for data in this kind of applications and in this experiment is missing. These tables compare the numbers of features classified as either bridges or not bridges in the model and in the data across three combinations of topological rules that define bridges. For example, on the left side of Table 12, a feature must have a topological relation meets-LineString-both with other objects at least once to be classified as a bridge. In the middle columns of the same table, a feature is classified as a bridge only if it has both meets-LineString-both AND crosses-LineString topological relations. Finally,

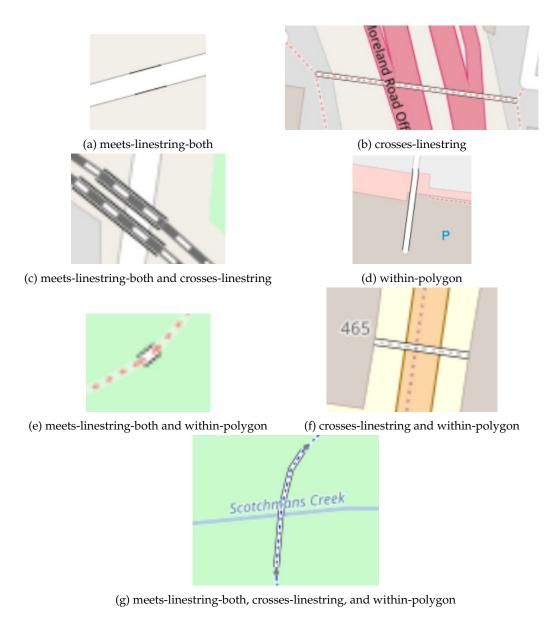


Figure 7: Examples of the itemsets from Table 9, shown on bridges in OSM.

in the rightmost columns, a feature must have all three topological relations with peripheral features to be classified as a bridge.

The results have been evaluated with five quality measures:

• Precision: fraction of objects in the dataset classified as bridges by the proposed approach (model) and also classified as bridges in the dataset.

$$precision = \frac{TP}{TP + FP}$$

item 1	item 2	item 3	support	(%)
meets-linestring	_	_	231 184	51.35
_	crosses-linestring	_	131227	29.15
meets-linestring	crosses-linestring	_	83406	18.53
_	_	within-polygon	211203	46.91
meets-linestring	_	within-polygon	92548	20.56
_	crosses-linestring	within-polygon	43951	20.56
meets-linestring	crosses-linestring	within-polygon	23072	5.12

Table 10: Frequent itemsets for all line objects in the state of Victoria using the 9IM.

item 1	item 2	item 3	support	(%)
meets-linestring-both	_	_	113095	25.12
_	crosses-linestring	_	133634	29.68
meets-linestring-both	crosses-linestring	_	49427	10.98
_	_	within-polygon	218512	48.53
meets-linestring-both	_	within-polygon	38749	8.61
_	crosses-linestring	within-polygon	44838	9.959
meets-linestring-both	crosses-linestring	within-polygon	11849	2.632

Table 11: Frequent itemsets for all line objects in the state of Victoria, using refined topological relations for line objects.

• Recall: fraction of objects in the dataset that are classified as bridges in the dataset and were also classified as bridges by the proposed approach.

$$recall = \frac{TP}{TP + FN}$$

 Accuracy: ratio of all the objects that were correctly classified as either bridges or not bridges to all the incorrectly classified objects. It captures how the approach (classification) compares to the existing classification in the dataset.

$$accuracy = \frac{TP + TN}{TP + TN + FP + FN}$$

Specificity: ratio of all objects that were correctly classified as not bridges by the proposed method, and all objects that were classified as not bridges in the dataset. It captures how many objects that are not classified as bridges in the dataset have been correctly classified as not bridges by the proposed method.

$$specificity = \frac{TN}{TN + FP}$$

• F1 score (less commonly called *Sørensen-Dice index*): the harmonic mean of precision and recall. This measure is commonly used for evaluation of machine learning classification tasks (for a review, see [35]).

$$F1score = 2 \cdot \frac{precision \cdot recall}{precision + recall}$$

www.josis.org

The quality measures for the proposed method using the 9IM are shown in Figure 8a and in Table 14. The same measures for the proposed method using refined topological relations for line objects are shown in Figure 8b and in Table 14. The proposed method was also applied to the OSM dataset for Switzerland in order to test if the method will be general enough to yield similar results elsewhere in the world. The quality assessment of these results is shown in Figure 9.

		Data					
		meets-LineString-both		AND crosses-LineString		AND within-Polygon	
		bridge	not bridge	bridge	not bridge	bridge	not bridge
Model	bridge	10548	220 636	8 489	74917	2553	20 519
	not bridge	322	218724	2381	364443	8 3 1 7	418841

Table 12: Contingency table for the results using the 9IM. AND means that this item is applied in conjunction with the previous item(s) to the left of it in an itemset, applied on the OSM dataset for the state of Victoria.

		Data					
		meets-LineString-both		AND crosses-LineString		AND within-Polygon	
		bridge	not bridge	bridge	not bridge	bridge	not bridge
Model	bridge	10 001	103 094	8 190	41237	2441	9 408
	not bridge	869	336266	2680	398123	8 429	429952

Table 13: Contingency table for the results using refined topological relations for line objects. AND means that this item is applied in conjunction with the previous item(s) to the left of it in an itemset, applied on the OSM dataset for the state of Victoria.

		9IM	
	meets-linestring	AND crosses-linestring	AND within-polygon
precision	0.0456	0.1018	0.1107
recall	$\boldsymbol{0.9704}$	0.7810	0.2349
accuracy	0.5092	0.8283	0.9360
specificity	0.4978	0.8295	0.9533
F1 score	0.0872	0.1801	0.1504
	Refined topolog	gical relations for line object	cts
	meets-linestring-both	AND crosses-linestring	AND within-polygon
precision	0.0884	0.1657	0.2060
recall	0.9201	0.7535	0.2246
accuracy	0.7691	0.9025	0.9604
specificity	0.7654	0.9061	0.9786
F1 score	0.1614	0.2717	0.2149

Table 14: Quality measures for the results using the 9IM and refined topological relations for line objects, applied on the OSM dataset for the state of Victoria.

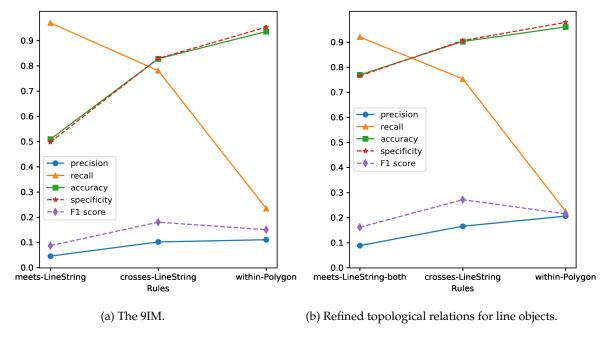


Figure 8: Quality measures for the results using the 9IM and refined topological relations for line objects, applied on the OSM dataset for the state of Victoria.

#### 6 Discussion

Our first observation is that the itemsets discovered in the experiment (Tables 8 and 9) are strongly comparable with the common sense, textual definitions of bridges (Table 1, Section 3). These definitions state that a bridge should carry a path or a road over an obstacle. In the discovered itemsets, the bridge crossing an obstacle is represented with the crosses-linestring relation. In the OSM dataset, a bridge is also part of the road or pedestrian network, and as such represents a specialization of a road network. This means that a bridge is not only a structure that carries a path or a road, but is the path or the road itself. This is the first, most common item in the itemsets discovered, captured as the meets-linestring relation.

Tables 8 and 9 show that our method was able to discover seven different frequent itemsets for bridges in the dataset with a minimum support of 20%. An important difference between the analysis based on refined topological relations for line objects (Table 9) and the 9IM (Table 8) is in the first (most frequent) item. With refined topological relations for line objects, we were able to identify that 92% of bridges in the dataset are meeting other line objects on both sides. In contrast, the 9IM was only able to learn that bridges usually meet at least one other line object in the dataset. The fact that the 9IM has also included the cases where these relations are present only on one side of the bridge has resulted in a higher support of 97%. Thus, only 5% of bridges meet other line objects on one side, and these are likely to be outliers or erroneous representations warranting inspection (examples of these bridges are shown in Figure 10). Thus, the refined topological relations for line objects

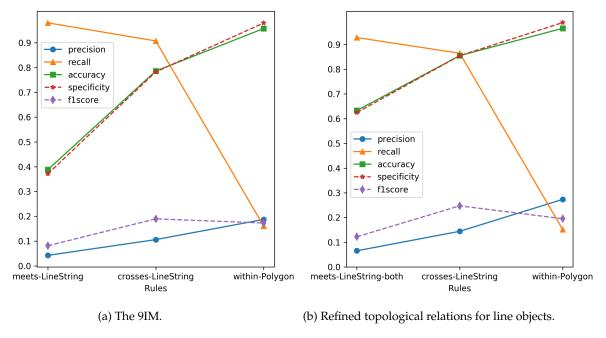


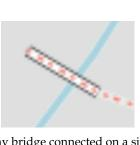
Figure 9: Quality of the results using the 9IM and refined topological relations for line objects on the OSM dataset for Switzerland.

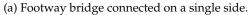
yield superior results enabling to identify and verify these marginal cases. A 5% error rate represents around approximately 500 objects just in our limited dataset.

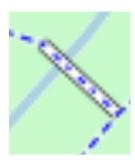
This difference is also present in the results for all line objects (Tables 11 and 10) where many more line objects have the relation meets-linestring (51%), compared to the relation meets-linestring-both (25%). This is to be expected because the latter is a proper subset of the meets-linestring relation set. Yet, it is also insufficiently specific to bridges. This effect propagates through the rest of the itemsets where these relations are present, while the other itemsets have similar support for both representations of topological relationships.

Evaluation of the results (Figure 8 and Table 14) shows how the quality of the classification changes with different itemsets. The evaluation is performed using three rules—meets-linestring-both, crosses-linestring, and within-polygon—which are being added from left to right with logical operator AND. In the last case, this means that an object needs to have all three relationships with its surrounding objects to be classified as a bridge.

Figure 8b and Table 14 show that precision, accuracy, and specificity improve with added rules (items), while recall starts high (92% for the refined relations) and sharply decreases when the third rule is introduced. They also show that the refined topological relations for line objects perform better than the 9IM. Both accuracy and specificity have high values starting above 75% for meets-linestring-both and rising to over 95% when all three rules are applied. This shows that the proposed method is able to classify most of the features correctly, and that the discovered rules are specific to bridges compared to







(b) Cycleway bridge meeting cycleway at a non-break point.



(c) Footway bridge connected on a single side.

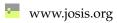


(d) Road bridges connected on a single side.

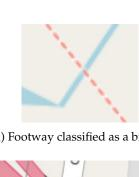
Figure 10: Examples of bridges meeting line objects only on one side.

other line objects in the dataset. On the other hand, the precision of the proposed method is low, and just reaches 20% when all three rules are applied. The reason is that many features that are not bridges are committed—incorrectly classified as bridges (Table 13). In other words, these conditions are only necessary for bridges, but are not unique to this class of objects. Figure 11 shows four examples of line objects which are not annotated as bridges in the data, but are classified as bridges by the model because they have topological relations meets-linestring-both and crosses-linestring with their peripheral objects. The example in Figure 11a shows a footway that is crossing a stream without a bridge which means that the bridge is possibly missing from the dataset. In Figures 11b and 11d, roads are crossing power-lines and meeting other road segments on both sides which makes them topologically identical to bridges in the model. The example in Figure 11c shows us that the obstacles being crossed by bridges can also have the topological characteristics of a bridge if they are a part of a network (i.e., meeting other line objects on both sides), because they will already have the topological relation crosses-linestring with the bridge. This problem may be solved by making further implications from semantics (i.e., a river is not likely to be a bridge, regardless of its topological relations), or by considering additional attribute information (i.e., tag layer=\* is often used in OSM to describe vertical relationships between overlapping objects such as roads). However, this is out of the scope of this paper and will be considered in the future studies.

Finally, the F1 score peaks at 27% with the rules meets-linestring-both and crosses-linestring applied. The low value of the F1 score is primarily caused by



the low precision. The refined topological relations method outperforms the 9IM by improving precision by 6%, accuracy and specificity by 7%, and the F1 score by 9% on the the combination of meets-linestring-both and crosses-linestring. The relative improvement on F1 score with the refined topological relations method is thus 50% over the 9IM-based rules. The 9IM achieves a slightly higher recall by 3%, since the relation meets-linestring is more general than the meets-linestring-both In summary, the overall classification performs best when applying the proposed refined topological relations over the 9IM, with the combination of rules meets-linestring-both and crosses-linestring.

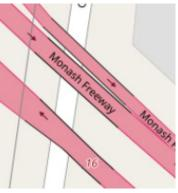


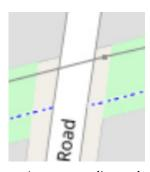
(b) Road crossing a power-line classified as a

(a) Footway classified as a bridge.



bridge.





fied as a bridge.

(c) Road being crossed by bridges (white) classi- (d) Road crossing a power-line and a cycleway classified as a bridge.

Figure 11: Examples of lines incorrectly classified as bridges by the model.

#### Conclusion and future work 7

This paper has addressed the problem of object classification in spatial datasets. It presents a departure from the majority of previous work where objects were classified based on attribute annotations of spatial features. Since such classification is often guided by textual definitions of the attributes and their values, and performed by humans, it is also prone to subjectivity and vague definitions, leading to classification inaccuracies. Another challenge that may affect the accuracy of classification is that textual definitions of objects may come in different languages which may also affect their interpretation, and studies have already proposed topology as a solution to these issues [15].

We address these problems based on a hypothesis that topological relationships between spatial objects in large datasets can be analysed automatically to support the classification of spatial objects. We propose an intrinsic approach for automated learning of object classes with frequent itemset mining. We demonstrate that such an approach is able to learn which topological relationships the objects of a given class commonly have with other objects in the dataset, and to express these relationships as topological constraints. The constraints can then be used to classify objects (either on their own or in conjunction with other approaches) or at least verify their classification.

In addition, this paper presents how topology can be used as a defining property for classes of spatial objects (Section 3). Furthermore, problems regarding the 9IM and its ability to show more complex relations, such as whether a line object in a network is connected on both sides to the network, have been discussed. We introduce a refinement of the 9IM for line objects, enabling to distinguish situations if a line object is connected on one or on both sides in topological scenarios that include more than two objects (Figure 1).

The proposed method has been tested on the OSM data for the state of Victoria, Australia. The aim of this case study is to analyze all objects belonging to the class *bridge*, and learn which topological relations these objects have with their surrounding objects in the dataset. The proposed approach was able to learn all the rules present in the textual definitions of bridges (Table 1), stating that a bridge should cross an obstacle and carry a path or a road over this obstacle. In addition, by learning these rules directly from the data, the proposed approach shows an additional benefit of recognising that in the OSM model the bridge itself represents a path or a road, rather than carrying it.

The evaluation has showed that the proposed approach is able to perform the classification task at a high standard. Using the meets-linestring-both and crosses-linestring rules, it is able to classify bridges with 90% accuracy, 90% specificity, and 75% recall. However, low precision (17%) is reached since a large number of line objects are incorrectly classified as bridges. Here, the refined topological relations for line objects have outperformed the 9IM in precision, accuracy, specificity, and F1 score by 6%, 7%, 7%, and 9% respectively, while having 3% lower recall. This shows that the proposed method can be successfully used to check the existing classification in the data but has problems when trying to discover errors by omission (i.e., error where an object should be classified as a bridge, but is not).

Overall, success of the case study has justified the plausibility of the proposed method, thus supporting the stated hypothesis. The proposed method contributes an automated way of defining classes of spatial objects, which can improve the classification quality of a dataset and save human effort. The primary utility of our method is that it enables one to efficiently learn class patterns from data, identify possible anomalies in the data, and present anomalous entries to an operator for verification, possibly through a graphical user interface.

The refined topological relations for line objects offer an alternative to the 9IM in cases where symmetrical connectivity of lines is important, such as networks. These topological constraints are important, yet may not be sufficient to distinguish between classes of objects with functionally similar properties (hence the low precision when applied to the entire dataset). This is in particular true for classes of objects that belong to the same semantic hierarchy, i.e., present specialisations of a concept (e.g., bridge vs overpass vs elevated

pathway). In future studies, the proposed method may be extended with additional geometrical, hierarchical [14], or even attribute properties, enabling to further differentiate classes of objects. Extensions of the proposed method are likely to be of particular interest to classes of objects that assure connectivity across the 3D dimension (i.e., tunnels and other crossings) and objects that assure transitions between environments (e.g., jetties and piers). The challenge lies in defining which properties should be studied, as they may differ between different geometry types. For example, length, number of nodes, angles, and the fact whether a line is open or closed might be interesting geometrical properties of line objects to consider.

## Acknowledgments

Support by the Australian Research Council (DP170100153) is acknowledged.

#### References

- [1] AGRAWAL, R., MANNILA, H., SRIKANT, R., TOIVONEN, H., AND VERKAMO, A. I. Fast discovery of association rules. In *Advances in knowledge discovery and data mining*, U. M. Fayyad, G. Piatetsky-Shapiro, P. Smyth, and R. Uthurusamy, Eds., vol. 12. American association for artificial intelligence, 1996, pp. 307–328.
- [2] ALEXANDROFF, P. Elementary concepts of topology. Dover, New York, NY, USA, 1961.
- [3] ALI, A. L., FALOMIR, Z., SCHMID, F., AND FREKSA, C. Rule-guided human classification of volunteered geographic information. *ISPRS journal of photogrammetry and remote sensing* 127 (2017), 3–15. doi:10.1016/j.isprsjprs.2016.06.003.
- [4] ALI, A. L., SCHMID, F., AL-SALMAN, R., AND KAUPPINEN, T. Ambiguity and plausibility: managing classification quality in volunteered geographic information. In *Proceedings of the 22nd ACM SIGSPATIAL international conference on advances in geographic information systems* (New York, NY, USA, 2014), SIGSPATIAL '14, ACM, pp. 143–152. doi:10.1145/2666310.2666392.
- [5] ALI, A. L., SCHMID, F., FALOMIR, Z., AND FREKSA, C. Towards rule-guided classification for volunteered geographic information. *ISPRS annals of photogrammetry, remote sensing and spatial information sciences II-3/W5* (2015), 211–217. doi:10.5194/isprsannals-II-3-W5-211-2015.
- [6] BARRON, C., NEIS, P., AND ZIPF, A. A comprehensive framework for intrinsic OpenStreetMap quality analysis. *Transactions in GIS 18*, 6 (2014), 877–895. doi:10.1111/tgis.12073.
- [7] BORGELT, C. Frequent item set mining. Wiley interdisciplinary reviews: data mining and knowledge discovery 2, 6 (2012), 437–456. doi:10.1002/widm.1074.
- [8] BORGES, K. A. V., LAENDER, A. H. F., AND DAVIS, C. A. Spatial data integrity constraints in object oriented geographic data modeling. In *Proceedings of the 7th ACM* international symposium on advances in geographic information systems (New York, NY, USA, 1999), GIS '99, ACM, ACM, pp. 1–6. doi:10.1145/320134.320136.

- [9] BRANDO, C., BUCHER, B., AND ABADIE, N. Specifications for user generated spatial content. In *Advancing geoinformation science for a changing world. Lecture notes in geoinformation and cartography*, S. Geertman, W. Reinhardt, and F. Toppen, Eds., vol. 1. Springer, Berlin, Heidelberg, Berlin, Heidelberg, 2011, pp. 479–495. doi:10.1007/978-3-642-19789-5\_24.
- [10] BRAVO, L., AND RODRIGUEZ, M. A. Formalization and reasoning about spatial semantic integrity constraints. *Data and knowledge engineering* 72 (2012), 63–82. doi:10.1016/j.datak.2011.09.006.
- [11] CLEMENTINI, E., AND DI FELICE, P. A comparison of methods for representing topological relationships. *Information sciences applications 3*, 3 (1995), 149–178. doi:10.1016/1069-0115(94)00033-X.
- [12] CLEMENTINI, E., AND DI FELICE, P. A model for representing topological relationships between complex geometric features in spatial databases. *Information sciences 90*, 1-4 (1996), 121–136. doi:10.1016/0020-0255(95)00289-8.
- [13] CLEMENTINI, E., DI FELICE, P., AND VAN OOSTEROM, P. A small set of formal topological relationships suitable for end-user interaction. In *Advances in spatial databases*. *SSD 1993. Lecutre notes in computer science* (1993), D. Abel and B. Chin Ooi, Eds., vol. 692, Springer, Berlin, Heidelberg, pp. 277–295. doi:10.1007/3-540-56869-7\_16.
- [14] CORCORAN, P., MOONEY, P., AND BERTOLOTTO, M. Spatial relations using high level concepts. *ISPRS international journal of geo-information* 1, 3 (2012), 333–350. doi:10.3390/ijgi1030333.
- [15] DUBE, M. P., AND EGENHOFER, M. J. An ordering of convex topological relations. In *Geographic information science*. *GIScience* 2012. *Lecture notes in computer science* (Berlin, Heidelberg, 2012), N. Xiao, M.-P. Kwan, M. F. Goodchild, and S. Shekhar, Eds., vol. 7478, Springer, Berlin, Heidelberg, pp. 72–86. doi:10.1007/978-3-642-33024-7\_6.
- [16] EGENHOFER, M. J., AND FRANZOSA, R. D. Point-set topological spatial relations. *International journal of geographical information systems* 5, 2 (1991), 161–174. doi:10.1080/02693799108927841.
- [17] EGENHOFER, M. J., AND HERRING, J. R. Categorizing binary topological relations between regions, lines, and points in geographic databases. Tech. rep., University of Maine, National Center for Geographic Information and Analysis and Department of Surveying Engineering, Department of Computer Science, 1990.
- [18] EGENHOFER, M. J., AND MARK, D. M. Naive geography. In *Spatial information theory: a theoretical basis for GIS. COSIT 1995. Lecture notes in computer science* (Semmering, Austria, 1995), A. U. Frank and W. Kuhn, Eds., vol. 988, Springer, Berlin, Heidelberg, pp. 1–15. doi:10.1007/3-540-60392-1\_1.
- [19] GIRRES, J. F., AND TOUYA, G. Quality assessment of the French OpenStreetMap dataset. *Transactions in GIS* 14, 4 (2010), 435–459. doi:10.1111/j.1467-9671.2010.01203.x.
- [20] GOODCHILD, M. F. Citizens as sensors: the world of volunteered geography. *GeoJournal* 69, 4 (2007), 211–221. doi:10.1007/s10708-007-9111-y.

- [21] GRÖGER, G., AND PLÜMER, L. Topology of surfaces modelling bridges and tunnels in 3D-GIS. *Computers, environment and urban systems* 35, 3 (2011), 208–216. doi:10.1016/j.compenvurbsys.2010.10.001.
- [22] HADZILACOS, T., AND TRYFONA, N. A model for expressing topological integrity constraints in geographic databases. In *Theories and methods of spatio-temporal reasoning* on theories and methods of spatio-temporal reasoning in geographic space. Lecture notes in computer science, A. U. Frank, I. Campari, and U. Formentini, Eds., vol. 639. Springer, Berlin, Heidelberg, Berlin, Heidelberg, 1992, pp. 252–268. doi:10.1007/3-540-55966-3\_15.
- [23] HAKLAY, M. M., BASIOUKA, S., ANTONIOU, V., AND ATHER, A. How many volunteers does it take to map an area well? The validity of Linus' law to volunteered geographic information. *The cartographic journal* 47, 4 (2010), 315–322. doi:10.1179/000870410X12911304958827.
- [24] HAN, J., CAI, Y., AND CERCONE, N. Knowledge discovery in databases: an attribute-oriented approach. In *Proceedings of the 18th international conference on very large data bases* (San Francisco, CA, USA, 1992), L.-Y. Yuan, Ed., VLDB '92, Morgan Kaufmann publishers Inc., pp. 547–559.
- [25] ISO. ISO 19157:2013: Geographic information—data quality. Tech. rep., 2013.
- [26] JILANI, M., CORCORAN, P., AND BERTOLOTTO, M. Automated highway tag assessment of OpenStreetMap road networks. In *Proceedings of the 22nd ACM SIGSPATIAL international conference on advances in geographic information systems* (New York, NY, USA, 2014), SIGSPATIAL '14, ACM, pp. 449–452. doi:10.1145/2666310.2666476.
- [27] KURATA, Y., AND EGENHOFER, M. J. The 9+- intersection for topological relations between a directed line segment and a region. In *Workshop on behaviour monitoring and interpretation*. *BMI '07* (2007), B. Gottfried, Ed., no. 42, TZI-Berichte, pp. 62–76.
- [28] LEWIS, J. A., AND EGENHOFER, M. J. Oriented regions for linearly conceptualized features. In *Geographic information science*. GIScience 2014. Lecture notes in computer science (2014), M. Duckham, E. Pebesma, K. Stewart, and A. U. Frank, Eds., vol. 8728, Springer, Cham, pp. 333–348. doi:10.1007/978-3-319-11593-1\_22.
- [29] MAJIC, I., WINTER, S., AND TOMKO, M. Finding equivalent keys in Open-StreetMap: semantic similarity computation based on extensional definitions. In *Proceedings of the 1st workshop on artificial intelligence and deep learning for geographic knowledge discovery* (New York, NY, USA, 2017), GeoAI '17, ACM, pp. 24–32. doi:10.1145/3149808.3149813.
- [30] MARK, D. M., AND TURK, A. G. Landscape categories in Yindjibarndi: ontology, environment, and language. In *Spatial information theory. Foundations of geographic information science. COSIT 2003. Lecture notes in computer science.* (Berlin, Heidelberg, 2003), W. Kuhn, M. F. Worboys, and S. Timpf, Eds., vol. 2825, Springer, Berlin, Heidelberg, pp. 28–45. doi:10.1007/978-3-540-39923-0\_3.
- [31] MÄS, S. Reasoning on spatial semantic integrity constraints. In *Spatial information the-ory. COSIT 2007. Lecture notes in computer science* (Berlin, Heidelberg, 2007), S. Winter,

- M. Duckham, L. Kulik, and B. Kuipers, Eds., vol. 4736, Springer, Berlin, Heidelberg, pp. 285–302. doi:10.1007/978-3-540-74788-8\_18.
- [32] RANDELL, D. A., CUI, Z., AND COHN, A. G. A spatial logic based on regions and connection. In *Proceedings of the third international conference on principles of knowledge representation and reasoning* (San Francisco, CA, USA, 1992), B. Nebel, C. Rich, and W. Swartout, Eds., KR'92, Morgan Kaufmann Publishers Inc., pp. 165–176.
- [33] SCHNEIDER, M., AND BEHR, T. Topological relationships between complex spatial objects. *ACM transactions on database systems* 31, 1 (2006), 39–81. doi:10.1145/1132863.1132865.
- [34] SHEEREN, D., MUSTIÈRE, S., AND ZUCKER, J. A data-mining approach for assessing consistency between multiple representations in spatial databases. *International journal of geographical information science* 23, 8 (2009), 961–992. doi:10.1080/13658810701791949.
- [35] SOKOLOVA, M., AND LAPALME, G. A systematic analysis of performance measures for classification tasks. *Information processing & management 45*, 4 (2009), 427–437. doi:10.1016/j.ipm.2009.03.002.
- [36] VALLIRES, S., BRODEUR, J., AND PILON, D. Spatial integrity constraints: a tool for improving the internal quality of spatial data. In *Fundamentals of spatial data quality*, R. Devillers and R. Jeansoulin, Eds. John Wiley & Sons, London, UK, 2010, pp. 161– 178. doi:10.1002/9780470612156.ch9.
- [37] VANDECASTEELE, A., AND DEVILLERS, R. Improving volunteered geographic data quality using semantic similarity measurements. *International archives of photogrammetry, remote sensing and spatial information sciences XL-2/W1*, May 2013 (2013), 143–148. doi:10.5194/isprsarchives-XL-2-W1-143-2013.
- [38] ZIELSTRA, D., AND ZIPF, A. A comparative study of proprietary geodata and volunteered geographic information for Germany. In 13th AGILE international conference on geographic information science (2010), pp. 1–15.